

#### WEST AFRICAN POWER POOL SYSTEME D'ECHANGES D'ENERGIE ELECTRIQUE OUEST AFRICAIN

# Development of WAPP GIS Database

**EU-Technical Assistance** 



Presented by: OYEWOLE JEREMIAH IFEOLUWA (WAPP M&E Specialist)



## Implementation

### Format and structure

Tables and files
Map layers and symbology
Map templates

#### Data

Substations and single line diagrams
Lines and circuits
Transformers and reactive compensation
Telecommunication
Metering
Power plants and

generators

#### Software

Software package customization
Software manual
Legal issues

#### Procedures

Distribution of database information
Use of database
Data update
Exchange of information

Manuel

#### Training

Preparation of presentation

- Training of WAPP
- Training of utilities

#### Assistance to GIS management

Updates reporting
Map preparation
Web site development
Web site management



## Data

- The GIS database presently includes the geo-localized data of about 600 substations, 800 transmission lines (totaling 50,000 km and including about 200 double circuit lines) and 200 power plants, either existing, in project or under study.
- HV transmission system only: from 330kV to 60kV
- Technical data to be included/updated on basis of the data collection performed recently for the synchronization study
- Additional Data will be provided through established focal points in member utilities



- Tables and files
- Map layers and symbology
- Map templates




#### Tables and files

- Transmission lines: design voltage, operating voltage, cable type and section, circuits (design/installed), length, commissioning date, transmission capacity, series compensation, shunt compensation telecommunication facilities (optic fibre, PLC),....
- Substations: voltage levels, substation type, transformers characteristics, reactive compensation, short-circuit capacity
- Power plants: characteristics of each generation unit, including installed and available capacity, fuel type, electrical characteristics including transformers



- Tables and files
- Map layers and symbology





- Tables and files
- Map layers and symbology
- Map templates










temediaments 10 Mais (Mar V 191) (2 001 (3 01) Converter (9 1 Mar) (3 044) (9 Mar) (2000 (3 0, 1) (3 0

Reactors Reactor (Reactor) (F. Childe, Nor (No.)





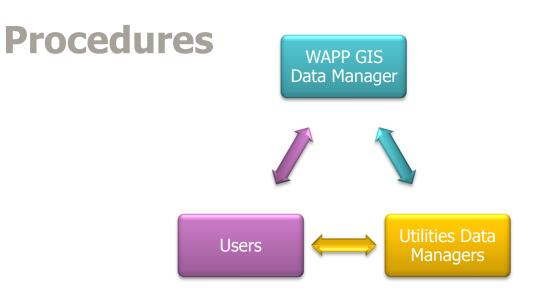
## Software

#### • Software package customization

- Updated QGIS software
- Configuration instructions;
- Project files
- GIS database
- Additional layers (background layers, aerial views, ..)

#### Software manual





- Organization
- Exchanges of information
- Distribution of database information
- Data update
- Use of database



## Training

- Training material package
- Training of WAPP experts
- Training of utilities experts



## **Assistance to GIS management**

- Updates and reporting
- Maps preparation
- Preparation and implementation of new developments
- Web site