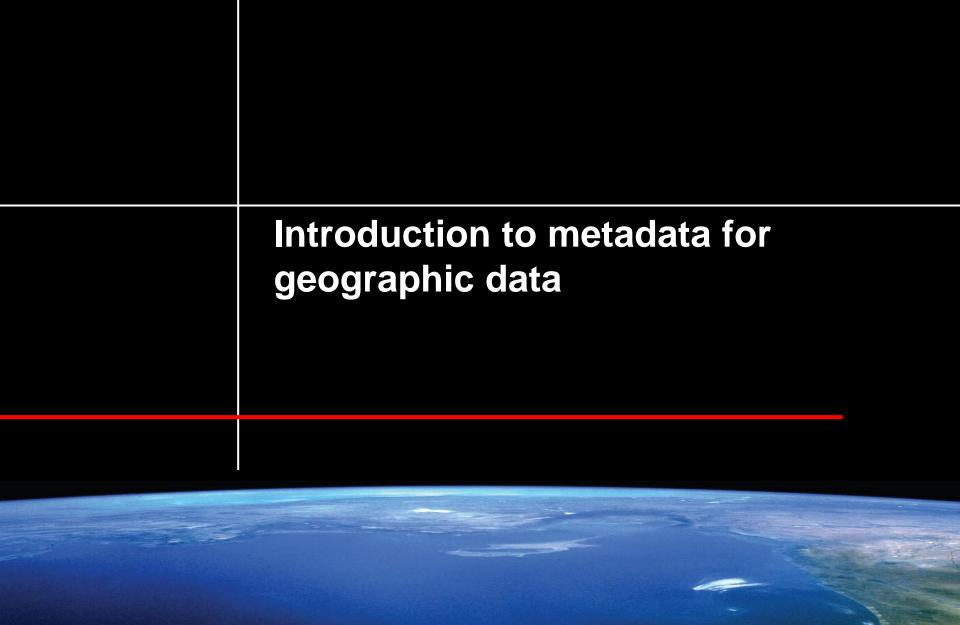
www.grid.unep.ch	Regional training workshop on geographical information system for energy planning
UNIVERSITÉ DE GENÈVE UNEP Geneva	Data and metadata collection guidelines Introduction to metadata for geographic data
	Dakar, 12 August 2014

Andrea de Bono Université de Genève UNEP/GRID-Geneva



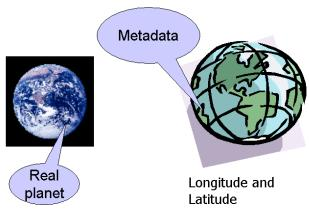
Metadata is a data....

...which describe another data.



It provides information about a certain item's content. For example, an image may include metadata that describes how large the picture is, the color depth, the image resolution, when the image was created, and other data.

Geospatial metadata (geographic metadata) is a type of metadata that is applicable to objects that have an explicit or implicit geographic extent



Metadata is a vital tool for management of spatial data and plays a key role in any spatial data infrastructure (SDI) initiative

The glue in a Spatial Data Infrastructure

Why metadata ?????

1) Access

2) Interoperability

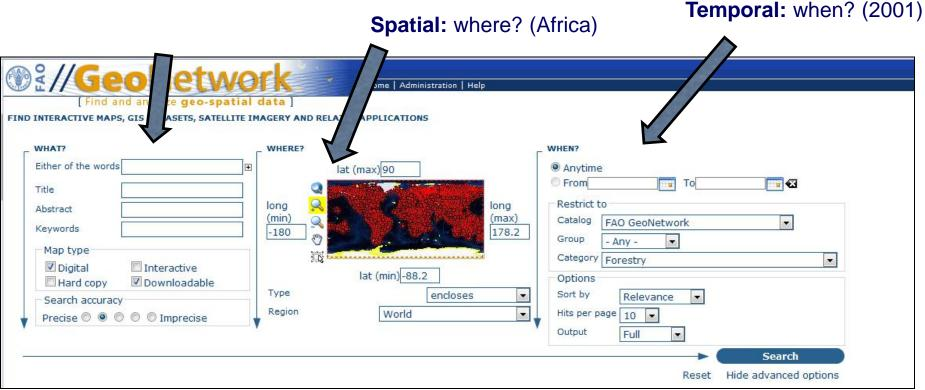
3) Management

4) Rights

5) Preservation

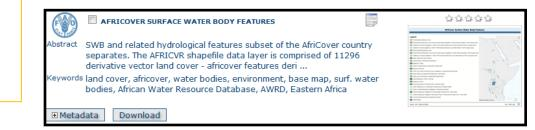
1) Access

Thematic: what? (water quality)



Access.

With metadata, it is possible to do search on different criteria such as geographic location, date last updated, etc..



2) Interoperability (i)

Standards, Standards, Standards, Standards, Standards, ...


Standards are everywhere: from the size and weight of the paper we place in our printers to the way we send emails. ..



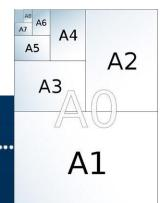




Interoperability: "the ability of two or more systems or components to exchange information and to use the information that has been exchanged"





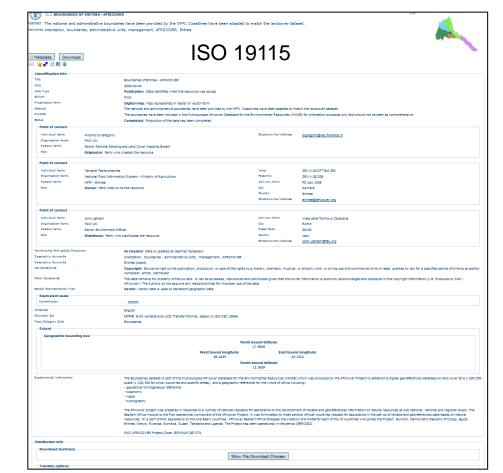


2) Interoperability (ii)

Geographic metadata standards:

Dublin Core FGDC ISO 19115/19139 SRTM elevation data 1km - hydrological model Identification Information File Identifier: {0D1F08C5-3A49-4F7A-8BFF-7713C08F1199} Title: SRTM elevation data 1km - hydrological model Abstract: SRTM elevation data 1km, derived from...... Service URL: www.myserver **Dublin Core** Resource Type: OGC Web Map Service 1.3.0 Originator: Andrea de Bono Publication Date: 2011-12-12 Metadata Language: English Data Thomo Theme Topics: Elevation and Derived Products, Inland Water Resources Spatial Domain West Bounding Longitude: -180 East Bounding Longitude: 180 North Bounding Latitude: 90 South Bounding Latitude: -90 ิ. (17) -

earlie





Metadata are based on standards, used to have the same level of information and prevent loss of knowledge about the data

3) Management

	Action	Title		Owner	Status	Method	▼ Date
	9920	Soils		gptadmin	Approved	Registration	2012-01-27
	<u>9888</u>	SRTM elevation data 1km - hyd	rological model	gptadmin	Approved	Editor	2011-11-10
	9 <u>19</u> 201	SRTM elevation data 90 m - hyd	SRTM elevation data 90 m - hydrological model		Approved	Registration	2011-11-10
	9920	SRTM elevation data 150 m - hy	/drological model	gptadmin	Approved	Registration	2011-11-10
	<u>988</u>	Modis land cover 2008 - 1km re	classified	gptadmin	Approved	Upload	2011-11-10
	<u></u>	Administrative boundaries at Re	gional level (circa NUTS 2)	gptadmin	Approved	Upload	2011-11-10
	<u>-</u> 223	Administrative boundaries at Na	tional level (1:100,000)	gptadmin	Approved	Upload	2011-11-10
	<u>9823</u>	Administrative boundaries at Na	tional level (1:1.000,000)	gptadmin	Approved	Upload	2011-11-10
	<u>-</u> 223	SRTM elevation data 1km - map	oping purpose	gptadmin	Approved	Upload	2011-11-10
	<u>- 228</u>	Catchment of the Black Sea		gptadmin	Approved	Upload	2011-11-10
	<u>9823</u>	Sub-Catchments of the Black Se	a	gptadmin	Approved	Upload	2011-11-10
		III table_main					
	<u>"</u>	variable_en		 md_languag - md_charac - 			ersic + metadat: +
	🖵 🗶 Z 🔀	Population - Total - BIDON	pop_total_bidon			0 19115:2003/19: 1.0	
		Terrestrial Area for WDPA - BIDON Urban Population - Average Annual Growth Rate - BIDON	terr_a_wdpa_bidon			O 19115:2003/19: 1.0 O 19115:2003/19: 1.0	
	<u>, 8</u> 23	DEM 5 minutes - All	pop_urban_growth_bidon etopo5 all.tif	24 4		0 19115:2003/19: 1.0	2 MNT 5 M
	<u>>></u>	DEM 5 minutes - An DEM 5 minutes - Continent	la_america_etopo5.tif	24 4		0 19115:2003/19 1.0	2 MNT 5 M
_		DEM 5 minutes - Continent	africa etopo5.tif	24 4		0 19115:2003/19: 1.0	2 MNT 5 M
	<u>998</u>	DEM 5 minutes - Continent	w asia etopo5.tif	24 4		0 19115:2003/19: 1.0	2 MNT 5 M
		DEM 5 minutes - Continent	europe_etopo5.tif	24 4		0 19115:2003/19: 1.0	2 MNT 5 N
	🖳 🍠 🌌 🔀	DEM 5 minutes - Continent	etopo5.tif	24 4		0 19115:2003/19: 1.0	2 MNT 5 M
		DEM 5 minutes - Continent	asia_pac_etopo5.tif	24 4		0 19115:2003/19: 1.0	2 MNT 5 M
	🗩 🍠 🖉 🔀 🔀	DEM 5 minutes - Continent	n america etopo5.tif	24 4		0 19115:2003/19: 1.0	2 MNT 5 M
		DEM 5 minutes - Ocean	etopo5 oc.tif	24 4		0 19115:2003/19: 1.0	2 MNT 5 M
_	🗩 🖉 🖉 🔀	Dams	dams pt	24 4		0 19115:2003/19: 1.0	2 Barrages
	<u>D</u> D D D.	Forests - Current	cur_forests.tif	24 4		0 19115:2003/19: 1.0	1 Forêts A
_		Forests - Original	orig_forests.tif	24 4	09.04.2002 15	0 19115:2003/19: 1.0	1 Forêts P
	<u>998</u>	Mangroves	mangrove po	24 4		0 19115:2003/19: 1.0	1 Mangrov
		Watershed Boundaries Level 1 - HYDRO1k	n_america_basins1.tif	24 4	16.10.2002 19	0 19115:2003/19 1.0	1 Bassins o
		Watershed Boundaries Level 1 - HYDRO1k	asia pac basins1.tif	24 4	16.10.2002 15	0 19115:2003/19: 1.0	1 Bassins o
		Watershed Boundaries Level 1 - HYDRO1k	w_asia_basins1.tif	24 4	16.10.2002 15	O 19115:2003/19: 1.0	1 Bassins of
		Watershed Boundaries Level 1 - HYDRO1k	africa_basins1.tif	24 4		O 19115:2003/19: 1.0	1 Bassins o
		Watershed Boundaries Level 1 - HYDRO1k	la_america_basins1.tif	24 4	16.10.2002 15	O 19115:2003/19: 1.0	1 Bassins o
		Watershed Boundaries Level 1 - HYDRO1k	europe_basins1.tif	24 4		O 19115:2003/19: 1.0	1 Bassins of
		Watershed Boundaries Level 2 - HYDRO1k	w_asia_basins2.tif	24 4		O 19115:2003/19: 1.0	1 Bassins o
		Watershed Boundaries Level 2 - HYDRO1k	n_america_basins2.tif	24 4		O 19115:2003/19: 1.0	1 Bassins o
		Watershed Boundaries Level 2 - HYDRO1k	europe_basins2.tif	24 4		O 19115:2003/19: 1.0	1 Bassins o
		Watershed Boundaries Level 2 - HYDRO1k	asia_pac_basins2.tif	24 4		O 19115:2003/19: 1.0	1 Bassins o
		Watershed Boundaries Level 2 - HYDRO1k	la_america_basins2.tif	24 4	2012012002 10	O 19115:2003/19: 1.0	1 Bassins o
		Watershed Boundaries Level 2 - HYDRO1k	africa_basins2.tif	24 4		0 19115:2003/19: 1.0	1 Bassins o
		Watershed Boundaries Level 3 - HYDRO1k	asia_pac_basins3.tif	24 4		0 19115:2003/19: 1.0	1 Bassins o
		Watershed Boundaries Level 3 - HYDRO1k	w_asia_basins3.tif	24 4		0 19115:2003/19: 1.0	1 Bassins o
		Watershed Boundaries Level 3 - HYDRO1k	n_america_basins3.tif	24 4		0 19115:2003/19: 1.0	1 Bassins o
		Watershed Boundaries Level 3 - HYDRO1k	europe_basins3.tif	24 4		0 19115:2003/19: 1.0	1 Bassins o
		Watershed Boundaries Level 3 - HYDRO1k	africa_basins3.tif		TOLTO OF IC	0 19115:2003/19: 1.0	1 Bassins (
		Watershed Boundaries Level 3 - HYDRO1k	la_america_basins3.tif	24 4		0 19115:2003/19: 1.0	1 Bassins (
		Administrative Boundaries - First Level (ESRI)	admin98_li	24 4		0 19115:2003/19: 1.0	1 Frontièr
		Drylands - Percent of Total Area	dry_percent	24 4		0 19115:2003/19: 1.0	2 Terres a
		Drylands - Total Area	dry_area	24 4		0 19115:2003/19: 1.0	2 Terres a
		Global 1km Land Cover - IGBP Legend	igbp.tif	24 4		0 19115:2003/19: 1.0	2 Couvert
		Global 1km Land Cover - IGBP Legend	la_america_igbp.tif	24 4	27.11.2002 19	O 19115:2003/19: 1.0	2 Couvert
		Global 1km Land Cover - IGBP Legend	asia pac igbp.tif	24 4		0 19115:2003/19: 1.0	2 Couvert

Manages the organization of data storage.

4) Rights (i)

Manages and protects the rights

metadata catalog don't gives directly the access to the spatial data:...

They inform the user about the existence of a dataset.

They manage the access to the resource according to the rights of different users:

- Visualization and export of metadata
- •Visualization of the data (trough web-mapping services eg WMS)
- •Access to the data (downloading)

Finally they inform the user about the right of use



4) Rights (ii)

License

A license is a contract under which the owner of copyright defines its counterparty the conditions under which these data can be:

- used,
- disseminated,
- modified

Examples: Customized license (FAO Africover)

Use Constraints	Copyright: Exclusive right to the publication, production, or sale of the rights to a literary, dramatic, musical, or artistic work, or to the use of a commercial print or label, granted by law for a specified period of time to an author, composer, artist, distributor
Other Constraints	The data remains full property of the owners. It can be accessed, reproduced and distributed given that the owner information is explicitly acknowledged and displayed in the copyright information (I.E. Produced by FAO - Africover). The Authors do not assume any responsibilities for improper use of the data.

Examples: Standardized license: Creative Common (CC)



Attribution CC BY

Most open build upon your work, even commercially, as long as they credit you for the original creation. This is the most accommodating of licenses offered. Recommended for maximum dissemination and use of licensed materials.

This license lets others distribute, remix, tweak, and



Least open

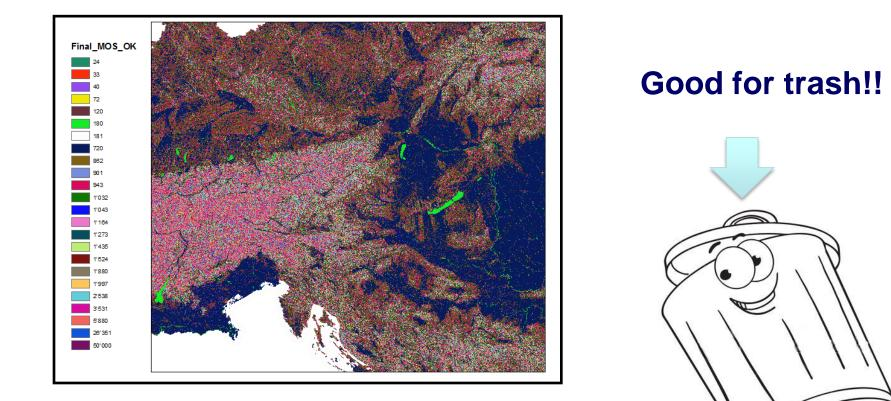
Attribution-NonCommercial-NoDerivs CC BY-NC-ND

This license is the most restrictive of our six main licenses, only allowing others to download your works and share them with others as long as they credit you, but they can't change them in any way or use them commercially.

http://creativecommons.org/examples

5) Preservation

Any idea ????





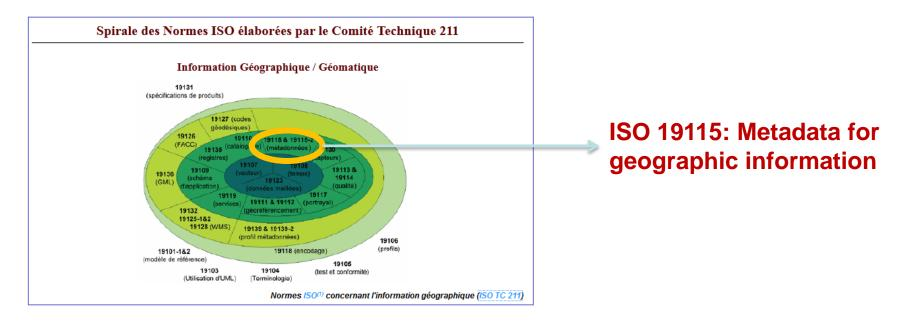
ISO has developed over 19 000 International Standards on a variety of subjects and more than 1000 new ISO standards are published every year



Scope

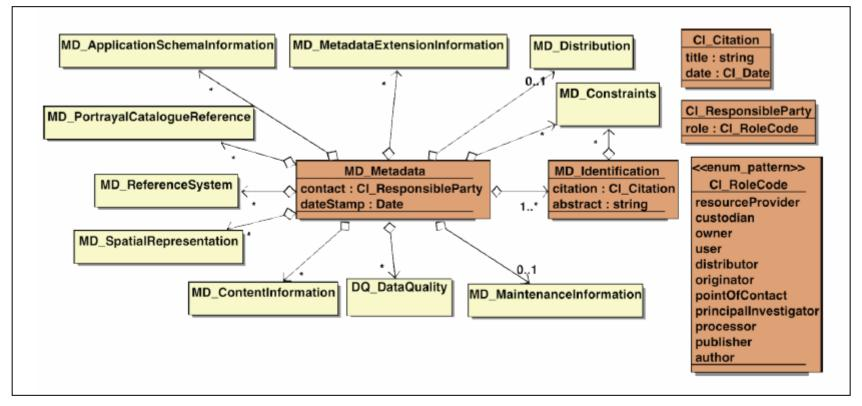
Standardization in the field of digital geographic information.

ISO/TC 211 aims to establish a structured set of standards for information concerning objects or phenomena that are directly or indirectly associated with a location relative to the Earth.





ISO 19115: Metadata for geographic information



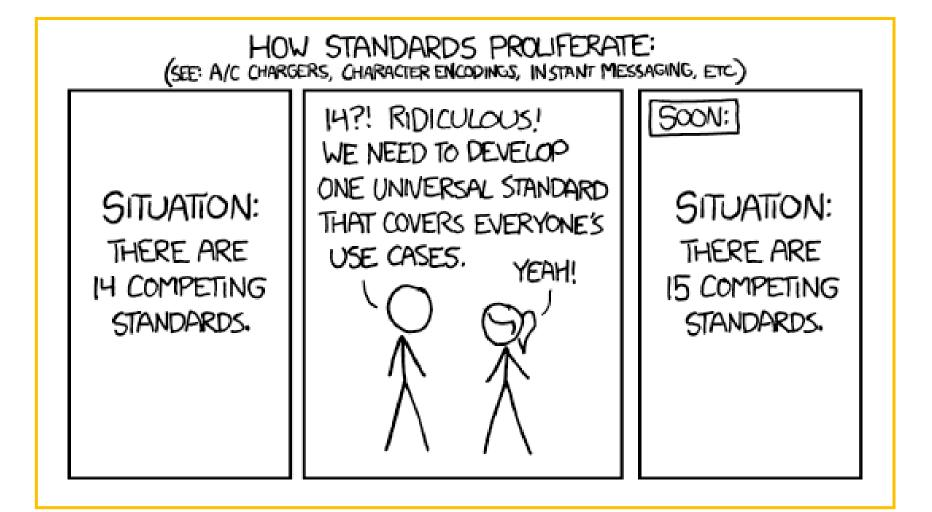
From :C. Plumejeaud, et al (2011): Opérationnalisation d'un profil ISO 19115 pour des métadonnées socio-économiques

The ISO 19115 Standard **defines an extensive set of metadata elements**; (typically only a subset of the full number of elements is used).

The standard offers the possibility to adapt the level of detail and richness of information needs and only information relating to the identification of the data set and the person responsible for the metadata record are required.

ISO 19115: the 5 most frequently used sections

Identification info) Title Date	Identification info basic information about the resource(s) to which the metadata applies mandatory			
Date type Abstract	Publication The ISO19115 metadata standard is the preferred metadata standard to use. If unsure			
Maintenance and update frequency Language	asNeeded			
Character set	utf8			
Topic category code	boundaries			
	ution info es information about the distributor of and options for obtaining the resource(s)			
OnLine resource	http://localhost:8080/geonetwork/srv/en/resources.get?id=13&fname=&access=private			
Reference system info Code Data quality info Hierarchy level Reference system info description of the spatial and temporal reference systems used in the dataset				
Metadata standard name Metadata standard version	ISO 19115:2003/19139 1.0			
Metadata author				
	Figure 2.18: Main metadata sections			







www.grid.unep.ch

Merci

debono@unepgrid.ch